

International Journal of Engineering

Journal Homepage: www.ije.ir

A Bi-level Programming Approach for Pre-positioning Emergency Warehouses

E. Saghehei^a, A. Memariani^{*b}, A. Bozorgi-Amiri^c

^a Department of Industrial Engineering, South Tehran Branch, Islamic Azad University, Tehran, Iran ^b Department of Electrical and Computer Engineering, Kharazmi University, Tehran, Iran ^c School of Industrial Engineering, College of Engineering, University of Tehran, Tehran, Iran

PAPER INFO

A B S T R A C T

Paper history: Received 20 March 2020 Received in revised form 02 September 2020 Accepted 03 September 2020

Keywords: Relief Supply Chain Bi-level Programming Evolutionary Algorithm National Emergency Warehouse Location-allocation Problem In some countries, regional authorities may attempt to rebalance the allocation of national facilities in benefit of their own region which, in turn, may cause disturbances in the central government's decision-making proces. Regarding the hierarchical nature of these types of decisions, classical optimization models are not effective in decision-making and the use of multi-level programming can increase the efficiency of planning. Our paper aims to address the issue of a bi-level programming model to conduct the location analysis of emergency warehouses. A three-echelon relief supply chain is considered in which the relief network involves national and regional warehouses and demand cities. The upper-level model decides on the location of rational warehouses, allocating them to regional warehouses. The lower-level model determines the location of regional warehouses and allocates them to demand points. The structure of both levels is based on the median location-allocation problem. Three solution approaches are presented based on the full enumeration and two types of nested evolutionary methods (genetic and heuristic local search algorithms). For the model to be used in Iran, the efficiency of the solution approaches.

doi: 10.5829/ije.2021.34.01a.15

1. INTRODUCTION

Although many advances in science and technology have contributed to the increased immunity of human beings against natural disasters, numerous crises have caused various socioeconomic damages annually. As evidenced in 2015, natural disasters affected more than 90 million people with 23000 people losing their lives in 113 countries. Added to this, the damage caused by these disasters is estimated to be \$ 66.5 billion [1]. Owing to both human and financial losses, interests and efforts are devoted to the development of disaster management strategies. It consists of four sequential stages: mitigation, preparedness, response, and recovery. At the preparedness stage, the aim is to decrease the operation time in the response phase [2]. Pre-positioning of emergency warehouses is one of the main tasks concerning the preparedness stage. Positioning relief supplies near the expected location of disaster is called

Management of the emergency warehouses network is considered the responsibility of the central government in most countries, and the design of this network is usually centralized at the upper-level of governance. Facility positioning is one of the key issues in designing a network of emergency warehouses for pre-positioning relief items. In some countries, the central government's decisions on the positioning of national resources have been ignored by regional decision-makers. Accordingly, provincial managers and parliamentarians use national facilities for their representative area regardless of

pre-positioning [3]. These relief supplies include food, potable water, medicine, vaccines, medical equipment, tents and generators [4]. Pre-positioning is one of the appropriate strategies employed to reduce human casualties and damages to the logistics infrastructure. This strategy may develop several benefits, including an improved response time and better purchase price of supplies for relief organizations [5].

^{*}Corresponding Author Institutional Email: <u>memariani@khu.ac.ir</u> (A. Memariani)

Please cite this article as: E. Saghehei, A. Memariani, A. Bozorgi-Amiri, A Bi-level Programming Approach for Pre-positioning Emergency Warehouses, International Journal of Engineering, Transactions A: Basics Vol. 34, No. 01, (2021) 128-139

planning prospects, influencing the central government's optimal decisions. Clearly, in field studies of facility positioning for managing logistics at times of disaster, the modeling approach of most previous studies was based on classical optimization techniques. The use of single-level programming to model the problem of positioning emergency warehouses in these countries is not highly efficient. Therefore, to encourage the greater participation of lower-level decision-makers in the planning process, the bi-level programming approach can be used to model the problem of pre-positioning emergency warehouses. In this paper, a bi-level optimization model is designed to apply locationallocation to national and regional warehouses. Owing to the bi-level optimization model complexity, in this paper, three innovative solution approaches are presented by full enumeration and the nested evolutionary sequential approach. The main contributions of this research can be summarized as follows:

- Introduction of a bi-level programming structure for the use of national and regional decision-makers in the field of emergency warehouse positioning
- Development of a bi-level model to locate and allocate national and regional warehouses for relief supply prepositioning
- Design of nested evolutionary approaches and an exact method based on full enumeration to solve binary bilevel location-allocation models
- Comparison of nested genetic and heuristic algorithms with different allocation modes to solve a model with a large number of variables

The remaining of this article is organized as follows. Section 2 and 3 are dedicated to review of the literature on pre-positioning problems and the application of single-level and bi-level programming in disaster logistics. Section 4 presents the bi-level model for location-allocation. Section 5 is related to the approaches to solve the model. Section 6 is devoted to the results of solving the optimization model. The final section presents conclusions and suggestions.

2. LITERATURE REVIEW

2. 1. Single-level Emergency Warehouses Location Many review articles are found on the application of optimization in disaster management, of which [6-8] have especially addressed the pre-positioning problem. Balcik, Bozkir and Kundakcioglu [9] reviewed and categorized the pre-positioning based on problem characteristics and the structure of optimization models. Rawls and Turnquist [10] modeled the pre-positioning problem to determine the location of the distribution center, level of relief items and assignment of distribution centers to demand points, using the stochastic mixinteger model and the Lagrangian L-shaped method (LLSM). In their next study, they developed the previous model considering the service quality constraint [11]. Bozorgi-Amiri, Jabalameli, Alinaghian and Heydari [12] presented a multi-objective optimization model for the pre-positioning problem. They used a robust optimization approach to model uncertainty. Verma and Gaukler [4] designed two models for facility positioning in the United States' Strategic National Stockpile, one being deterministic and the other stochastic. The amount of damage inflicted upon response facilities and population centers was considered a probabilistic function of distance-damage. The results indicated that the costs of facility locationing in the stochastic model were less than those in the deterministic model. Rezaei-Malek, Tavakkoli-Moghaddam, Zahiri and Bozorgi-Amiri [13] developed a stochastic model to analyze the location of warehouses and design a distribution plan. The objective functions were considered to be the response time post-disaster and operation costs at the predisaster phase. Mohammadi, Ghomi and Jolai [14] presented a stochastic multi-objective model for the relief supply pre-positioning problem in which the demand covering and total cost and satisfaction ratio were considered objectives. Javadian, Modares and Bozorgi-Amiri [15] formulated the relief supply chain to locate local distribution centers and central warehouses. They proposed two multi-objective evolutionary algorithms and compared them with e-constraint method based real data in Iran case study. Aslan and Celik [16] proposed two-stage stochastic programming in which the first stage includes the emergency warehouse location and relief supply transportation planning in the second stage. Their optimization model's innovation was taking into account the probabilistic cost of repairing damaged roads.

2. 2. Bi-level Location in Disaster Logistic Decentralized decision-making problems are typically modeled under the Stackelberg game [17]. These problems can be modeled in the form of bi-level programming. In other words, an optimization problem as the leader (upper-level) is limited by another optimization problem as the follower (lower-level) [18]. In bi-level programming, the leader sets his/her decision first, and then the follower decides to optimize his/her goals while being aware of the decision taken by the follower. Not until does it reach the equilibrium point, this process continues [19]. The general form of the bilevel programming model is formulated as follows:

$$\min_{x \in X, y \in Y} F(x, y)$$
st
$$y \in argmin\{f(x, y): g(x, y) \le 0, y \ge 0\}$$

$$y \in Y$$

$$G(x, y) \le 0$$

$$x \ge 0$$
(1)

- (

`

where G(x, y) and g(x, y) denote the upper and lower level constraints, respectively.

The application of bi-level location in disaster logistics is concerned with evacuation, relief distribution, facility location, and pre-positioning. Each of these problems can be divided into two phases (pre and postdisaster). As Table 1 shows, most studies have focused on evacuation, and fewer researches have investigated the effect of pre-positioning emergency warehouses. Kongsomsaksakul, Yang and Chen [20] provided a bilevel optimization model for an evacuation plan, based on a problem presented by the Stackelberg game. Planning authority and evacuees were considered to be the leader and the follower, respectively. The leader determined the number and locations of shelters, and the follower selected the target shelter and route. Hua-li, Xun-qing and Yao-feng [21] developed a locationrouting problem in the urban emergency system as bilevel programming in which the objective of the upperlevel was to maximize the total time satisfaction served and the lower-level was to minimize the total cost. Li, Nozick, Xu and Davidson [22] in their study developed a scenario-based bi-level model for evacuation planning. The facility planner and network user were considered as upper and lower decision-makers, respectively. The upper-level was a two-stage stochastic programming model for location and allocation. The lower-level model was concerned with the network decision-maker regarding route selection. Camacho-Vallejo, González-Rodríguez, Almaguer and González-Ramírez [23] proposed a bi-level programming model to optimize the location of distribution centers in humanitarian logistics. The government of the affected country and non-profit international organizations were considered to be the upper-level and the lower-level, respectively. The objective functions of the upper and lower level model were known to be the minimization response time and the minimization cost of sending relief items to the storage center. Gutjahr and Dzubur [24] developed a multi-

	Problem	Disaster	Upper-level		Lower-level			
Author's			Decision	Objective function	Decision	Objective function	Solving	Uncerainty
Kongsomsaksakul, Yang and Chen [20]	Evacuation	General	Shelter location	Evacuation time(↓)	Route choice	Travel Time(↓)	Nested evolutionary	-
Ng, Park and Waller [27]	Evacuation	Manmade	Shelter location	Evacuation time(↓)	Route choice	Travel Time(↓)	Nested evolutionary	-
Apivatanagul, Davidson and Nozick [28]	Evacuation	Hurricane	location- Allocation	Risk, travel time(↓)	Route choice	Travel Time(↓)	Heuristic algorithm	+
Li, Nozick, Xu and Davidson [22]	Evacuation	Hurricane	location- Allocation	Cost(↓)	Route choice	Travel Time(↓)	Heuristic algorithm	+
Hua-li, Xun-qing and Yao-feng [21]	Facility location	General	Location	Cost(↓)	Route choice	Time satisfaction(1)	Genetic algorithm	-
Camacho-Vallejo, González- Rodríguez, Almaguer and González-Ramírez [23]	Distribution	Earthquake	Allocation	Response time(↓)	Allocation	Shipping cost(↓)	Heuristic algorithm	-
Gutjahr and Dzubur [24]	Distribution	General	Location	Costs(\downarrow), Uncovered demand(\downarrow)	Allocation	Wardrop equilibrium(↓)	Exact method	-
Xu, Wang, Zhang and Tu [25]	Distribution	Earthquake	Location	Weighted distance(↓)	Route choice	Transportation times(\downarrow)	Genetic algorithm	+
Chen, Tadikamalla, Shang and Song [29]	Pre- positioning	Earthquake	location- Allocation	Response time(↓)	Allocation	Allocation fairness(↓)	Nested differential evolution	-
Safaei, Farsad and Paydar [26]	Pre- positioning	Flood	Location- Allocation	Cost(↓)	Allocation	Supply risk(\downarrow)	Exact method	+
Haeri, Motlagh, Samani and Rezaei [30]	Pre- positioning	Earthquake	Location- Inventory	Unsatisfied demand(↓) Cost(↓)	Allocation	Transportation costs(↓)	Fuzzy goal programming	+

objective bi-level optimization model to locate distribution centers in a relief supply chain. The aidproviding organization was regarded as the leader and the beneficiaries as followers. The objectives of the leader were to minimize the total opening cost for distribution centers and total uncovered demand, and the followers' objective was to provide user equilibrium related to the leader. Xu, Wang, Zhang and Tu [25] proposed a multiobjective bi-level programming for the location-routing problem in the post-earthquake phase. The leader (Rescue Control Center) decided on the location of distribution centers, and the follower (Logistics Company) selected an optimal route to collect relief supplies from distribution centers. Road conditions were considered a source of uncertainty in this optimization model. Safaei, Farsad and Paydar [26] utilized a bi-level programming model to locate distribution centers and select suppliers. The leader's objective function was to minimize operational costs and uncoated demands, and the lower-level aimed to minimize the risk of the supplier's choice.

3. PROBLEM DESCRIPTION

In this paper, the disaster emergency network was assumed to comprise three stages (see, Figure 1). The first stage includes a set of national warehouses, the second contains regional warehouses, and the last is comprised of demand cities. Regional warehouses receive their relief supplies from national warehouses. Demand cities are serviced only from regional warehouses, and the direct shipment of goods from national warehouses to demand cities is prohibited.

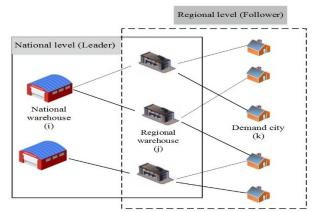


Figure 1. Bi-Level Emergency Warehouse Location-Allocation Problem (BL-EW-LAP)

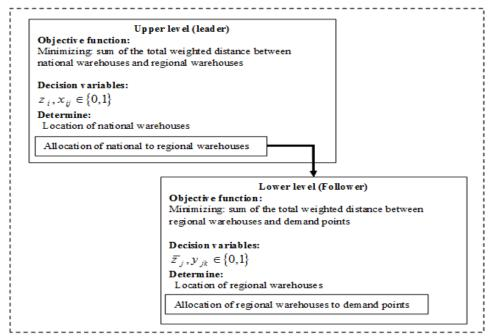


Figure 2. Framework of model for bi-level location-allocation problem

According to Figure 2. the problem has a bi-level structure for which the national top-level decision-maker is regarded as the leader and regional decision-maker as the follower. The aim of both decision-makers is to locate warehouses that completely cover all demands. The leader makes the decision on the location of national warehouses, and their assignment to regional warehouses. The case holds the same for the follower deciding on the location of regional warehouses and their assignment to demand cities. The following assumptions are considered for modeling:

- This model considers a single relief item
- The capacity of each emergency warehouse at both levels is based on the proportion of demand covered by candidate cities.
- Each demand city cannot be served by more than one regional warehouse.
- Each regional warehouse cannot be served by more than one national warehouse.
- The total capacity of all located regional warehouses must be more than the total weight of demand cities.
- The total capacity of all located national warehouses must be greater than the capacity of all regional warehouses.

There is no shipping between the same warehouses in each stage.

Indices

I set of candidate cities for national warehouses

J set of candidate cities for regional warehouses

K set of demand cities

Parameters:

 urd_{ij} Road distance of national warehouse *i* from regional warehouse *j*

 lrd_{jk} Road distance of regional warehouse *j* from demand cities *k*

 ldw_k Demand weight associated to demand cities k

 $ucap_i$ Capacity of national warehouse i

lcap_j Capacity of regional warehouse *j*

umax Number of national warehouses to establish

lmax Number of regional warehouses to establish **Decision variable:**

 $Z_i = 1$ if a national warehouse is established at candidate city *i*, and 0 otherwise.

 $X_{ij} = 1$ if regional warehouse *j* is allocated to national warehouse *i*, and 0 otherwise.

 $\bar{Z}_j = 1$ if a regional warehouse is established at candidate city *j*, and 0 otherwise.

 $Y_{jk} = 1$ if demand point k is allocated to regional warehouse *j* and 0 otherwise.

 udw_j Demand weight associated to each regional warehouse j

 $\left(udw_j = \sum_{k=1}^k ldw_k * Y_{jk}\right)$

BL-EW-LAP Model: Upper-level model (ULM)

$$min \qquad \sum_{i=1}^{n} \sum_{j=1}^{m} udw_j urd_{ij} X_{ij} \tag{2}$$

Subject to:
$$\sum_{i=1}^{n} Z_i = umax$$
 (3)

$$\sum_{i=1}^{n} X_{ij} = 1 \qquad \forall j \tag{4}$$

$$\sum_{j=1}^{m} u dw_j X_{ij} \le u cap_i Z_i \quad \forall i$$
(5)

$$\sum_{k=1}^{k} ldw_k Y_{jk} = \sum_{i=1}^{n} udw_j X_{ij} \quad \forall j$$
(6)

$$Z_i, X_{ij} \in \{0,1\}$$
 (7)

Lower-level model (LLM)

$$Min \quad \sum_{j=1}^{m} \sum_{k=1}^{k} ldw_k lrd_{jk} Y_{jk} \tag{8}$$

Subject to:
$$\sum_{j=1}^{m} \overline{Z}_j = lmax$$
 (9)

$$\sum_{j=1}^{m} Y_{jk} = 1 \quad \forall k \tag{10}$$

 $\sum_{k=1}^{k} ldw_k Y_{jk} \le lcap_i \bar{Z}_j \quad \forall j \tag{11}$

$$\sum_{k=1}^{k} ldw_k Y_{jk} = \left(\sum_{i=1}^{n} udw_j X_{ij}\right) \bar{Z}_j \quad \forall j$$
(12)

$$\bar{Z}_{j}, Y_{jk} \in \{0,1\}$$
 (13)

Equations (2)-(7) refer to the upper-level model (ULM), whereas Equations (8)-(13) represent the lowerlevel model (LLM). Equations (7) and (13) set binary conditions for the decision variables of both levels. The objective function of the upper-level is to minimize the total weighed distance between national and regional warehouses. Equation (3) ensures that the maximum number of national warehouses that can be established on the candidate sites is equal to (umax). From equation (4), it is guaranteed that each regional warehouse i is likely to be allocated to national warehouse *i*. Equation (5) is to ensure that the regional warehouse allocated to the national warehouse will not exceed the capacity. Equation (6) is a balance constraint for each regional warehouse. In other words, the amount of demand weights of cities allocated to a regional warehouse should be equal to the value allocated from the national warehouse. Similar to that of the upper-level, the objective function of the lower-level model minimizes the total weighed distance between regional warehouses and demand cities (Equation (8)). The interpretation of Equations (9)-(12) is similar to that of Equations (3)-(6). In fact, in Equation (12), udw_i is equal to $\sum_k ldw_k * Y_{ik}$; therefore, udw_i becomes a decision variable. Consequently, the equation will be non-linear. To linearize Equation (12), we utilize A_{ik} as an auxiliary variable and introduce the following sub-situations:

$$\sum_{k=1}^{k} ldw_k Y_{jk} = \sum_{i=1}^{n} \sum_{k=1}^{k} ldw_k A_{jk} X_{ij} \quad \forall j$$

$$\tag{14}$$

$$A_{jk} \le Y_{jk} \quad \forall j,k \tag{15}$$

$$A_{jk} \le \bar{Z}_j \quad \forall j,k \tag{16}$$

$$A_{jk} \ge Y_{jk} + \bar{Z}_j - 1 \quad \forall j,k \tag{17}$$

$$A_{jk} \in \{0,1\} \tag{18}$$

4. SOLUTION ALGORITHMS

Several approaches have been proposed to classify algorithms for bi-level optimization problems that can be generally divided into two groups; classical and evolutionary approaches [31]. For bi-level programming to be a strong NP-hard problem [32], utilization of evolutionary algorithms for this type of problems is wellsuited. Applications of evolutionary algorithms for bilevel programming can be divided into four groups: i) Single level transformation, ii) Nested, iii) Multiobjective, iv) Co-evolutionary [33]. Genetic algorithm is one of the most effective evolutionary algorithms frequently used for bi-level optimization problems. In [34-37], the genetic algorithm is utilized in the nested evolutionary sequential approach. Different types of evolutionary algorithms have also been used to solve facility location bi-level programming models. Huang and Liu [38] developed an interactive evolutionary framework for mixed integer bi-level programming in the location-allocation problem. They employed genetic algorithm for the lower-level model and enumeration vertex method for the upper-level model. Chen, Tadikamalla, Shang and Song [29] developed an improved differential evolution algorithm (IDE) to solve a binary bi-level model for the emergency warehouse location-allocation problem. The computational results of IDE were compared with the results of conventional differential evolution algorithms.

As Table 2 shows, there have been three approaches developed to tackle the BL-EW-LAP. The first approach, named Full Enumeration and Exact Algorithm (FE-EA), is based on explicit complete enumeration methods. The general structure of the second and third approaches is based on the Nested Evolutionary Approach (NEA). These approaches have been named Nested Genetic and Exact Solution (NG-ES) and Nested Heuristic Local Search and Exact Solution (NHLS-ES), for which the genetic algorithm and the heuristic local search algorithm have been proposed to solve ULM. In both approaches, the LLM has been solved by the exact algorithm. In this

TABLE 2. The solution approaches for BL-EW-LAP

Name of Algorithm	Type of approach	Upper-level solution	Lower-level solution
FE-EA	Full enumeration	Exact algorithm	Exact algorithm
NG-ES	Nested evolutionary	Genetic algorithm	Exact algorithm
NHLS-ES	nested evolutionary	Heuristic local search	Exact algorithm

study, GAMS was used with branch-bound algorithm as an exact algorithm in the proposed approaches.

4. 1. Full Enumeration and Exact Algorithm (FE-EA) According to Figure 3, in the first step, the FE-EA algorithm identifies all the allocation modes of national warehouses to regional warehouses (X_{ij}) . In the second and third steps, (X_{ij}) are sent to the LLM and the optimal solutions of the LLM $(\overline{Z}_{j}^{*}, Y_{jk}^{*})$ are calculated by the exact algorithm. In steps 4 and 5, (Y_{jk}^{*}) as a parameter are sent to the ULM and the optimal solutions of the ULM and the optimal solutions of the uLM (Z_{i}^{*}, X_{ij}^{*}) are calculated for all cases through the exact algorithm. Finally, the best solution of the ULM is determined to be the optimal solution for the bi-level problem.

4. 2. NEA for the BL-EW-LAP Model In this approach, in the first step, an initial solution $(Z_i, X_{ij}, \overline{Z}_j, Y_{jk})$ is generated for the bi-level model. In the next step, X_{ij} is sent as a parameter for LLM. In the sequel, through the exact algorithm, optimal solutions of the LLM $(\overline{Z}_{i}^{*}, Y_{jk}^{*})$ are calculated. In the next step, the values $(\bar{Z}_{i}^{*}, Y_{ik}^{*})$ are transferred to ULM and replaced with the previous solutions. Then, the evaluation phase is performed. In this framework, the genetic algorithm and the heuristic local search algorithm are proposed separately. In the initial solution phase, $(Z_i, \overline{Z_j})$ are generated randomly, and (X_{ij}, Y_{jk}) are calculated through the two heuristic allocation algorithms (Demand algorithm or Average distance algorithm), presented in [39]. In both heuristic allocation algorithms, assignment of facilities is based on the nearest distances. The difference between heuristic methods is the sorting criteria of nodes and their priority determination in the assignment. In the demand algorithm (DE), regional warehouses and demand cities with higher demand weights (udw_i, ldw_k) are of higher priorities. In Average distance algorithm (AD), regional warehouses with the highest average distance to national warehouses and demand cities with the highest average distance to the regional warehouses are of higher priorities. Since allocation processes at upper and lower levels are performed through two allocation methods, in the NEA framework, four algorithms can be separately used to solve the model for each approach.

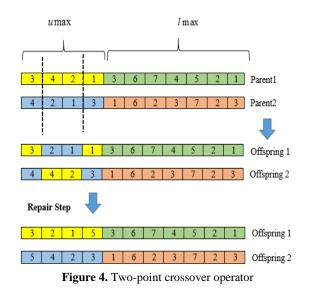
4. 3. Nested Genetic-Exact Solution (NG-ES) Generally, this algorithm consists of two phases; the initial solution generation and the evaluation phase.

- 1: **Construct** all allocation modes of the ULM (X_{ij})
- 2: Let X_{ij} be as a parameters into the LLM
- 3: Calculate \overline{Z}_{j}^{*} , Y_{jk}^{*} by an exact algorithm
- 4: Let Y_{jk}^* be as a parameters into the ULM
- 5: **Calculate** $Z_i^*, X_{ij}^*, OF_{ULM}^*$ for each Y_{jk}^* by an exact algorithm
- 6: **Find** $Min\{OF_{ULM}^*\}$

Figure 3. Pseudo-code of FE-EA algorithm

Figure 13 presents the Pseudo code of NG-ES. In the initial solution phase, an initial population (POP_0) is generated. As Figure 4 shows, the structure of the chromosome is composed of two parts, the first one assigned to locating the national warehouse and the second dedicated to locating the regional warehouse. The length of the array for both parts is equal to the maximum number of warehouses, which can be placed at national and regional levels(*umax*, *lmax*). A solution is made by unique integers between 1 and m for part 1 and unique integers between 1 and n for part 2. In this phase, demand cities are allocated to regional warehouses, and (Y_{ik}) is calculated by one of the heuristic allocation algorithms. In the next step, the weight associated to each regional warehouse (udw_i) is calculated using equation $(\sum_k ldwY_{ik})$. Again, through the heuristic allocation algorithm, regional warehouses are allocated to the national warehouse, and (X_{ij}) is calculated. Next, (X_{ij}) is sent to LLM as the parameter. In the next step, LLM is solved using the exact algorithm. Afterward, the optimal of LLM (Y_{ik}^*) is sent for ULM. solution Regarding (Y_{ik}^*) , (X_{ii}) is modified and replaced with the previous solution.

In the evaluation phase of the algorithm, crossover and mutation operators were applied to the existing solutions. A two-point crossover operator was designed according to Figure 4. In the crossover operation, one of the two parts of the chromosome is randomly selected with the same chance (probability of selection = 0.5), and the two-point crossover operator is applied to that part. If each chromosome part contains a duplicate index indicating an infeasible solution, it will be modified as observed in Figure 5. Similar to the crossover operator, the mutation operation selects one part of the chromosome randomly with the same chance. Afterward, one cell is randomly selected and replaced with an index not existing in the parent. Therefore, the mutation operator produces an offspring from one parent chromosome.



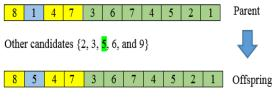


Figure 5. Mutation operator

4. 4. Nested Heuristic Local Search-Exact Solution (NHLS-ES) The general structure of NHLS-ES is similar to that of NG-ES. Figure 12 presents the Pseudo code of the NHLS-ES algorithm. The initial solution generation is the same as the NG-ES algorithm. The evaluation phase uses the mutation operator to generate a neighborhood solution. Mutation operator selects one part of the chromosome randomly. The probability of the selection for the first and second parts of the chromosome is calculated based on formulas (19) and (20), respectively. Figure shows the neighbor search operator.

$$p_{first} = u \max / (u \max + l \max)$$
⁽¹⁹⁾

$$p_{\text{second}} = l \max / (u \max + l \max)$$
⁽²⁰⁾

The mutation operator is sequentially three-point, two-point, and one-point. In each iteration of the mutation process, if it is better than the best solution, the objective value of a new solution is considered the best solution. At each stage of mutation, the Sub-Iter is specified as the number of internal repetitions. If in that number of repetitions, the objective value is not improved, the type of mutation is changed from threepoint to two-point and eventually from two-point to onepoint. Generally, unless the best answer improves the number of iterations (MaxCon), the algorithm stops.

5. RESULTS

5. 1. Case Study The model parameters were adjusted based on the Iran case study. Nine large cities and all centers of provinces in Iran (31 provinces) were selected as national and regional warehouses candidates, respectively. Furthermore, 118 cities with more than 150000 people were considered demand cities. According to formula (21), (udw_k) is calculated based on the earthquake risk (ER) and the population of the city (PO). Population statistic was extracted from the

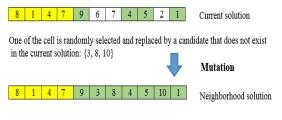


Figure 6. Neighbor search operator

Statistical Center of Iran website based on the Population and Housing Census (2016). The Iranian Code of Practice for Seismic Resistant Resign of Building, Standard No.2800 was used to calculate the earthquake risk of the cities (ER).

$$udw_k = ER_k * PO_k \tag{21}$$

In this paper, to calculate the distances matrix between nodes (urd_{ij}, lrd_{jk}) , road distance was obtained from the Google Maps Platform and Distance Matrix API service. A code was written in Python programming language to determine the distance matrix of nodes (urd_{ii}, lrd_{ik}) .

5. 2. Computational Results The small size problem was solved by FE-EA, and the optimal location and allocation were reported. When the lower-level problem was solved to optimality, the performance assessment of the bi-level problem was conducted using the upper-level objective [33]. Table 3 reports the numerical results obtained by NG-ES and NLS-ES algorithms for the upper-level. As Table 3 show, two algorithms from NG-ES and one from NLS-ES were obtained as the optimal solution.

Owing to the inefficiency of FE-EA in large-size problems, it is only solved by NHLS-S and NG-ES. Tables 4 and 5 report the best and the average values for all algorithms. The minimum value of the leader's objective function is related to NG-ES with the DE-AD code. This algorithm uses the DE and AD algorithm to allocate facilities at upper and lower levels, respectively. As Figures 7 and 8 show, based on the best and average value, NG-ES (DE-AD) outperforms other algorithms and is selected as the appropriate algorithm for BL-EW-LAP. According to Figure 9, all types of NG-ES algorithm have better performance than NHLS-ES for standard deviation. In addition, NHLS-ES is converged much faster than NG-ES is (Figure 10). Since BL-EW-LAP is a strategic and long-term problem, CPU time is not considered the important criterion to select an appropriate algorithm.

Figure 11 illustrates the behavior of the objective functions and the effect of the leader's response on the follower for different solutions. The leader is monotonically decreasing, while the follower has some fluctuation. Table 6 depicts the effect of parameters (umax, lmax) change on the value of the objective function. With the increasing number of national warehouses, the objective function of both levels is

TABLE 3. Results of all algorithm for the upper-level in the small size problem

NHLS-ES	NG-ES	Algorithm code
912589320.2	912589320.2	DE-DE
946221123	912589320.2	DE-AD
946221123	946221123	AD-DE
946221123	1101597134	AD-AD

reduced, but the increase in the number of regional warehouses does not affect the objective function of the leader and follower models.

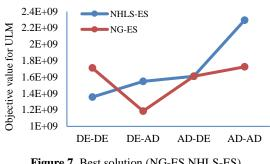


Figure 7. Best solution (NG-ES,NHLS-ES)

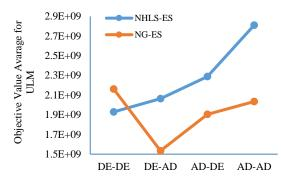


Figure 8. Average of solutions (NG-ES,NHLS-ES)

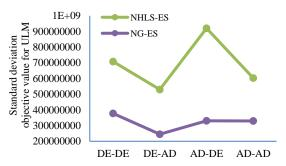


Figure 9. Standard deviation of solutions (NG-ES,NHLS-ES)

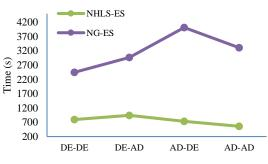


Figure 10. CPU time of Algorithms (NG-ES,NHLS-ES)

Algorithm code	Average of leader solutions	Best solution Leader	Best solution follower	Standard deviation	CPU time
DE-DE	1929385300	1356849145	19240511260	708256048.8	797.2
DE-AD	2062886677	1548416948	12505727872	529921735	943.8
AD-DE	2287684536	1610141001	16760613398	920550513	736.8
AD-AD	2810441087	2293225935	15642906833	602752285.6	560.3

TABLE 4. Results of NHLS-ES algorithm for the large size problem

TABLE 5. Results of NG-ES algorithm for the large size problem

Algorithm code	Average of leader solutions	Best solution Leader	Best solution follower	Standard deviation	CPU time
DE-DE	2161814222	1186002289	15220205195	377314775	2448
DE-AD	1665766868	2135123991	12515807758	449096980	2821
AD-DE	1904908088	1610141001	13067224449	330637134	4015
AD-AD	2033692902	1725735466	16780294548	329650646	3307

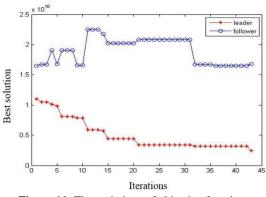


Figure 11. The variations of objective functions

TABLE 6. Impact of change (umax, lmax) on objective functions

umax	lmax	Leader objective function	Follower objective function
2	3	912589320.2	2913096362
2	4	912589320.2	2913096362
2	5	912589320.2	2913096362
3	4	768888241.7	2709942156
3	5	768888241.7	2709942156

6. CONCLUSION

In this paper, a new bi-level programming model was designed for location-allocation emergency warehouses in the pre-positioning relief supply problem. In this model, the leader makes a decision on the location and allocation of national warehouses by predicting the location of regional warehouses and allocating them to demand cities. The application of this type of modeling suits countries where the design of the relief network is decentralized. The contribution of our problem in the prepositioning literature is to model the location-allocation emergency warehouses problem in the framework of bilevel optimization. This model can also be used in the decentralized business supply chain. One requirement of logistic planning in disaster management is a limitation in the dispatch time of relief items from national warehouses to regional warehouses and the regional warehouse to service demand points. Accordingly, as a future suggestion, some constraints can be considered on the response time or coverage radius for national and regional warehouses. This helps the optimization model to become more realistic. Furthermore, there is more than one decision-maker at national and regional levels, leading to the design of multi-leader and multi-follower bi-level models. This kind of problem has more complexity than single leader/follower bi-level programming, especially for discrete problems. Another modeling suggestions is to consider various objective functions for upper-level and lower-level models. Furthermore, this problem can be modeled in the context of critical facility location.

Based on the comparison of NG-ES and NHLS-ES, it can be concluded that the developed algorithms compute the solution of the acceptable accuracy with a reasonable amount of time for a real problem. The NG-ES approach exhibited better results in this paper in terms of the standard deviation of solutions. The genetic algorithm exploits the well observed solutions, and it increases the intensification of the algorithm. NG-ES (DE-AD) outperformed all the sub-groups of NG-ES and NHLS-ES with the best, average and standard deviation of solutions for models with many variables. The main reasons behind the superiority of NG-ES (DE-AD) over three other nested genetic algorithms are concerned with the allocation method. The solution generation of all modes of NG-ES and NHLS-ES is a bottom-up approach (lower-level model to upper-level model), meaning that to calculate (X_{ij}) , (Y_{jk}) must be calculated first. In certain cases, the generation of good solutions for the follower

may exclude the generation of good solutions for the leader. This mechanism reduced the exploration of the search space (diversification), influencing its performance considerably. The development of nested evolutionary with different initial solution mechanisms and an exact method to solve these large size problems precisely can be a suggestion for further research.

7. REFRENCES

- CRED, Disaster data: A balanced perspective. 2015.<u>http://reliefweb.int/report/world/cred-crunch-newsletter-issue-no-41-february-2016-disaster-data-balanced-perspective.</u>
- Gharib, Z., Bozorgi-Amiri, A., Tavakkoli-Moghaddam, R. and Najafi, E., "A cluster-based emergency vehicle routing problem in disaster with reliability", *Scientia Iranica, Transaction E, Industrial Engineering*, Vol. 25, No. 4, (2018), 2312-2330, DOI: 10.24200/SCI.2017.4450.
- Akkihal, A.R., "Inventory pre-positioning for humanitarian operations", Massachusetts Institute of Technology, Doctoral dissertation, (2006),
- Verma, A. and Gaukler, G.M., "Pre-positioning disaster response facilities at safe locations: An evaluation of deterministic and stochastic modeling approaches", *Computers & Operations Research*, Vol. 62, (2015), 197-209, DOI: 10.1016/j.cor.2014.10.006.
- Rawls, C.G. and Turnquist, M.A., "Pre-positioning and dynamic delivery planning for short-term response following a natural disaster", *Socio-Economic Planning Sciences*, Vol. 46, No. 1, (2012), 46-54, DOI: 10.1016/j.seps.2011.10.002.
- Caunhye, A.M., Nie, X. and Pokharel, S., "Optimization models in emergency logistics: A literature review", *Socio-Economic Planning Sciences*, Vol. 46, No. 1, (2012), 4-13, DOI: 10.1016/j.seps.2011.04.004.
- Anaya-Arenas, A.M., Renaud, J. and Ruiz, A., "Relief distribution networks: A systematic review", *Annals of Operations Research*, Vol. 223, No. 1, (2014), 53-79, DOI: 10.1007/s10479-014-1581-y.
- Hoyos, M.C., Morales, R.S. and Akhavan-Tabatabaei, R., "Or models with stochastic components in disaster operations management: A literature survey", *Computers & Industrial Engineering*, Vol. 82, (2015), 183-197, DOI: 10.1016/j.cie.2014.11.025.
- Balcik, B., Bozkir, C.D.C. and Kundakcioglu, O.E., "A literature review on inventory management in humanitarian supply chains", *Surveys in Operations Research management Science*, Vol. 21, No. 2, (2016), 101-116, DOI: 10.1016/j.sorms.2016.10.002.
- Rawls, C.G. and Turnquist, M.A., "Pre-positioning of emergency supplies for disaster response", *Transportation research part B: Methodological*, Vol. 44, No. 4, (2010), 521-534, DOI: 10.1016/j.trb.2009.08.003.
- Rawls, C.G. and Turnquist, M.A., "Pre-positioning planning for emergency response with service quality constraints", *OR Spectrum*, Vol. 33, No. 3, (2011), 481-498, DOI: 10.1007/s00291-011-0248-1.
- Bozorgi-Amiri, A., Jabalameli, M.S., Alinaghian, M. and Heydari, M., "A modified particle swarm optimization for disaster relief logistics under uncertain environment", *The International Journal of Advanced Manufacturing Technology*, Vol. 60, No. 1-4, (2012), 357-371, DOI: 10.1007/s00170-011-3596-8.
- Rezaei-Malek, M., Tavakkoli-Moghaddam, R., Zahiri, B. and Bozorgi-Amiri, A., "An interactive approach for designing a robust disaster relief logistics network with perishable

commodities", *Computers & Industrial Engineering*, Vol. 94, (2016), 201-215, DOI: 10.1016/j.cie.2016.01.014.

- Mohammadi, R., Ghomi, S.F. and Jolai, F., "Prepositioning emergency earthquake response supplies: A new multi-objective particle swarm optimization algorithm", *Applied Mathematical Modelling*, Vol. 40, No. 9, (2016), 5183-5199, DOI: 10.1016/j.apm.2015.10.022.
- Javadian, N., Modares, S. and Bozorgi-Amiri, A., "A bi-objective stochastic optimization model for humanitarian relief chain by using evolutionary algorithms", *International Journal of Engineering, Transaction A: Basics*, Vol. 30, No. 10, (2017), 1526-1537.
- Aslan, E. and Çelik, M., "Pre-positioning of relief items under road/facility vulnerability with concurrent restoration and relief transportation", *IISE Transactions*, Vol. 51, No. 8, (2019), 847-868, DOI: 10.1080/24725854.2018.1540900.
- 17. Simaan, M. and Cruz Jr, J.B., "On the stackelberg strategy in nonzero-sum games", *Journal of Optimization Theory and Applications*, Vol. 11, No. 5, (1973), 533-555.
- Sakawa, M. and Nishizaki, I., "Cooperative and noncooperative multi-level programming, Springer Science & Business Media, Vol. 48, (2009).
- Bracken, J. and McGill, J.T., "Mathematical programs with optimization problems in the constraints", *Operations Research*, Vol. 21, No. 1, (1973), 37-44.
- Kongsomsaksakul, S., Yang, C. and Chen, A., "Shelter locationallocation model for flood evacuation planning", *Journal of the Eastern Asia Society for Transportation Studies*, Vol. 6, (2005), 4237-4252, DOI: 10.11175/easts.6.4237.
- Hua-li, S., Xun-qing, W. and Yao-feng, X., A bi-level programming model for a multi-facility location-routing problem in urban emergency system, in Engineering education and management. 2012, Springer.75-80.
- Li, A.C., Nozick, L., Xu, N. and Davidson, R., "Shelter location and transportation planning under hurricane conditions", *Transportation Research Part E: Logistics and Transportation Review*, Vol. 48, No. 4, (2012), 715-729, DOI: 10.1016/j.tre.2011.12.004.
- Camacho-Vallejo, J.-F., González-Rodríguez, E., Almaguer, F.-J. and González-Ramírez, R.G., "A bi-level optimization model for aid distribution after the occurrence of a disaster", *Journal of Cleaner Production*, Vol. 105, (2015), 134-145, DOI: 10.1016/j.jclepro.2014.09.069.
- Gutjahr, W.J. and Dzubur, N., "Bi-objective bilevel optimization of distribution center locations considering user equilibria", *Transportation Research Part E: Logistics and Transportation Review*, Vol. 85, (2016), 1-22, DOI: 10.1016/j.tre.2015.11.001.
- Xu, J., Wang, Z., Zhang, M. and Tu, Y., "A new model for a 72h post-earthquake emergency logistics location-routing problem under a random fuzzy environment", *Transportation Letters*, Vol. 8, No. 5, (2016), 270-285, DOI: 10.1080/19427867.2015.1126064.
- Safaei, A.S., Farsad, S. and Paydar, M.M., "Robust bi-level optimization of relief logistics operations", *Applied Mathematical Modelling*, Vol. 56, (2018), 359-380, DOI: 10.1016/j.apm.2017.12.003.
- Ng, M., Park, J. and Waller, S.T., "A hybrid bilevel model for the optimal shelter assignment in emergency evacuations", *Computer-Aided Civil and Infrastructure Engineering*, Vol. 25, No. 8, (2010), 547-556, DOI: 10.1111/j.1467-8667.2010.00669.x.
- Apivatanagul, P., Davidson, R.A. and Nozick, L.K., "Bi-level optimization for risk-based regional hurricane evacuation planning", *Natural hazards*, Vol. 60, No. 2, (2012), 567-588, DOI: 10.1007/s11069-011-0029-9.
- 29. Chen, Y.-x., Tadikamalla, P.R., Shang, J. and Song, Y., "Supply allocation: Bi-level programming and differential evolution

138

algorithm for natural disaster relief", Cluster Computing, Vol., (2017), 1-15, DOI: 10.1007/s10586-017-1366-6.

- 30. Haeri, A., Motlagh, S.-M.H., Samani, M.R.G. and Rezaei, M.S., "A bi-level programming approach for improving relief logistics operations: A real case in kermanshah earthquake", Computers & Industrial Engineering, (2020), 106532, DOI: 10.1016/j.cie.2020.106532.
- 31. Sinha, A., Malo, P. and Deb, K., "A review on bilevel optimization: From classical to evolutionary approaches and applications", IEEE Transactions on Evolutionary Vol. 22, No. 2, (2017), 276-295, DOI: Computation. 10.1109/TEVC.2017.2712906.
- 32. Hansen, P., Jaumard, B., Savard, G. and Computing, S., "New branch-and-bound rules for linear bilevel programming", SIAM Journal on Scientific, Vol. 13, No. 5, (1992), 1194-1217.
- 33. Talbi, E.-G., A taxonomy of metaheuristics for bi-level optimization, in Metaheuristics for bi-level optimization. 2013, Springer.1-39.
- 34. Shepherd, S. and Sumalee, A., "A genetic algorithm based approach to optimal toll level and location problems", Networks and Spatial Economics, Vol. 4, No. 2, (2004), 161-179, DOI: 10.1023/B:NETS.0000027771.13826.3a.
- 35. Wang, G.-m., Wang, X.-j., Wan, Z.-p. and Jia, S.-h., "An adaptive genetic algorithm for solving bilevel linear programming problem", Applied Mathematics and Mechanics, Vol. 28, No. 12, (2007), 1605-1612, DOI: 10.1007/s10483-007-1207-1.
- Zuo, Z., Kanamori, R., Miwa, T. and Morikawa, T., "A study of 36. both optimal locations and toll levels road pricing using genetic algorithm", Journal of the Eastern Asia Society for Transportation Studies, Vol. 8, (2010), 145-156, DOI: 10.11175/easts.8.145.
- 37. Parvasi, S.P., Mahmoodjanloo, M. and Setak, M., "A bi-level school bus routing problem with bus stops selection and possibility of demand outsourcing", Applied Soft Computing
- Vol. 61, No., (2017), 222-238, DOI: 10.1016/j.asoc.2017.08.018.
- 38. Huang, B. and Liu, N., "Bilevel programming approach to optimizing a logistic distribution network with balancing requirements", Transportation Research Record, Vol. 1894, No. 1, (2004), 188-197, DOI: 10.3141/1894-20.
- 39. Saranwong, S. and Likasiri, C., "Product distribution via a bilevel programming approach: Algorithms and a case study in municipal waste system", Expert Systems with Applications, Vol. 44, (2016), 78-91, DOI: 10.1016/j.eswa.2015.08.053.

8. Appendix: Pseudo Code of Solution Algorithms

- 1: Input
- Let Sub iter be internal loop iteration 2.
- 3: Let Lmax be number of local search method
- 4: Let CON be a counter that initially set to 0
- Let MaxCON be the maximum number of trials that the 5: algorithm is not improved improve the solution*/
- 6. Generate an initial solution/*integer string* /
- For all chromosomes 7.
- 8: Calculate Yik by the allocation heuristic algorithm
- **Calculate** $udw_j = \sum_k ldw_j Y_{jk}$ 9:
- 10: **Calculate** X_{ii} by the allocation heuristic algorithm
- 11: Let X_{ij} be as a parameters into the LLM
- **Calculate**, Y_{jk}^* by an exact algorithm
- 12:
- 13: Let Y_{jk}^{*} be as a parameters into the ULM
- 14: Update udw_i and calculate X_{ij} by the allocation heuristic algorithm based on chromosome
- 15: L=1
- 16: Best Solution = Current Solution
- 17: While Con < MaxCon

- 18: iter =1
- Repeat 19:
- Create new neighborhood by mutation method 20:
- Calculate new neighborhood objective function 21: 22:
- If $F_{New} \leq F_{Best}$ 23.
- Current solution = new neighborhood 24: Iter=iter+1
- 25: **Until** (iter \leq Sub-iter)
- 26: If current solution < Best Solution
- 27: Best Solution = current solution
- 28: L=L
- 29: Con=0
- 30: Else
- 31: L=L+1
- 32: If L>Imax
- 33: L=1
- 34: Con=Con+1
- 35: End 36:
 - Output best solution found Figure 12. Pseudo-code of NHLS-ES
- 1. Input
- 2. Let P_c be the percentage of Crossovers population
- Let P_m be the percentage of Mutation population 3.
- Let npop be the size of population 4.
- Let *Spr* be the percentage of Selection pressure rate 5.
- Let *CON* be a counter that initially set to 0 6.
- Let MaxCON the maximum number of trials that the 7. algorithm is not improved
- 8. Selection method of parent /*Roulette wheel selection*/ **Initial Solution generation**
- Generate an initial population of chromosomes (pop_0) 9. /*integer string*/
- 10 For all chromosomes
- Calculate Y_{jk} by the allocation heuristic algorithm 11.
- **Calculate** $udw_j = \sum_k ldw_j Y_{jk}$ 12.
- 13. **Calculate** X_{ij} by the allocation heuristic algorithm
- Let X_{ij} be as a parameters into the LLM 14.
- **Calculate** Y_{jk}^* by an exact algorithm 15.
- 16. Let Y_{jk} be as a parameters into the ULM
- 17. **Update** udw_j and calculate X_{ij} by the allocation heuristic algorithm

Evaluation phase: While CON < MaxCON

- $n_c = npop * p_c$ / * number of chromosomes that will be 19 generated by crossover*/
- 20 i = 1:

18

- 21. While $i \le n_c/2$
- Select two chromosomes as parents based on Roulette wheel 22. selection
- 23 Generate two offspring chromosomes by crossover operator
- $n_m = npop * p_m;$ /* number of chromosome that will be 24. mutated*/
- j = 1;25
- While $j \le n_m$ 26.
- 27. Select a random chromosome
- Mutate chromosome 28. 29.
- For each new chromosome 30. Repeat 10 to 17 steps
- 31.
- Calculate OF_{ULM} of each new chromosome 32. Merge and sort population Update stop condition
- 33. If the best solution not improve
- 34. CON = CON + 1
- 35. Else
- 36. CON = 0
- End 37

38.

- Output best solution
 - Figure 13. Pseudo-code of NG-ES

Persian Abstract

در برخ کشورها مدیران منطقه ای تلاش می کنند تسهیلات ملی را به نفع مناطق خود تخصیص دهند که این موضوع باعث اختلال در نظام تصمیم گیری دولت مرکزی می شود. با توجه به ساختار سلسله مراتبی این نوع تصمیم گیری ها، استفاده از مدلهای بهینه سازی کلاسیک از کارایی مناسبی در تصمیم گیری برخوردار نمی باشد و استفاده از رویکردهای بهینه سازی چند سطحی می تواند باعث افزایش اثربخشی برنامه ها شود. مقاله ما با هدف بکارگیری رویکرد برنامه ریزی دوسطحی در مساله مکانیابی انبارهای اضطراری بحران انجام شده است. یک زنجیره تامین امدادی سه لایه ای شامل انبارهای ملی، منطقه ای و نقاط تقاضا به عنوان شبکه امداد رسانی در نظر گرفته شده است. مدل سطح بالا در خصوص مکان یابی انبارهای ملی و تخصیص آنها به انبارهای منطقه ای و نقاط تقاضا به عنوان شبکه امداد رسانی در نظر گرفته شده است. مدل سطح بالا در خصوص مکان یابی انبارهای ملی و تخصیص آنها به انبارهای منطقه ای تصمیم گیری میکند. مدل سطح پایین نیز مکان انبارهای منطقه ای و تقاط تقاضا به عنوان شبکه امداد رسانی در نظر گرفته شده است. تقاضا را مشخص میکند. ساختار هر دو مدل براساس مساله مکان یابی-تخصیص میانه تنظیم شده است. سه روش براساس رویکرد حل براساس شمارش کامل و دو الگوریتم تقاضا را مشخص میکند. ساختار هر دو مدل براساس مساله مکان یابی-تخصیص میانه تنظیم شده است. سه روش براساس رویکرد حل براساس شمارش کامل و دو الگوریتم تماضلی تودرتو (الگوریتم ژنتیک و جستجو همسایگی) ارائه شده است. مدل در ایران استفاده شده است و اثربخشی الگوریتمها برای دو سایه مساله حلی شده است. بدست آمده نشان دهنده عملکرد مناسب رویکردهای حل می باشد.

چکیدہ